

Maps

Alberta British Isles Sudan





A monthly current events resource for Canadian classrooms

Routing Slip: (please circulate)



WHAT IN THE WORLD?

Level 1, 2022/2023: Issue 8

PUBLISHER

Eric Wieczorek

EDITOR-IN-CHIEF

Janet Radschun Wieczorek

ILLUSTRATOR

Mike Deas

CONTRIBUTORS

Krista Clarke

Rosa Harris

Catriona Misfeldt

Erin Thomas

WHAT IN THE WORLD? © is published eight

times during the school year by: LesPlan Educational Services Ltd.



#1 - 4144 Wilkinson Road Victoria BC V8Z 5A7 www.lesplan.com

PHONE: (toll free) 888 240-2212

FAX: (toll free) 888 240-2246

TWITTER: @LesPlan

SUBSCRIBE to WHAT IN THE WORLD? ©

at a cost of \$28.75 per month per school.

COPYRIGHT AND LICENCE

These materials are protected by copyright. Subscribers may copy each issue for use by all students and teachers within one school. Subscribers must also ensure that the materials are not made available to anyone outside their school.

COMPLIMENTARY SAMPLE

Please let us know if you or a colleague would like to receive a complimentary sample of any of our publications.

Hay'sxw'qa!

LesPlan is grateful to the Lkwungen Peoples, the Songhees and Esquimalt Nations, on whose unceded land we now live, and do our work.

We welcome your comments and appreciate your suggestions. Please contact us at any time.

MISSION STATEMENT

LesPlan Educational Services Ltd. aims to help teachers develop students' engagement in, understanding of, and ability to critically assess current issues and events by providing quality, up-to-date, affordable, ready-to-use resources appropriate for use across the curriculum.





I have had many parents comment to me about how great they think What in the World? is, and they look forward to each month's issue coming home... This is a great resource for a small country school to explore the global issues that affect us all.

> K. Camelon, Grade 7/8 teacher Admaston, ON

PUBLICATION SCHEDULE

A publication schedule listing the release dates for each issue is posted on the Subscriber page of our website at:

www.lesplan.com/en/subscribers



Complete this map assignment to better understand the article *Albertans Are Going To The Polls*.

INSTRUCTIONS

- 1. Obtain the required resources and read all the instructions before starting.
- 2. Colour your map **after** all labelling is completed.
- 3. Print in pencil only first, then go over the printing in black ink.
- 4. Work carefully and neatly.

Resources Required: pencil, black pen, pencil crayons, ruler, eraser and an atlas.

- **Part A** Locate and label Alberta in CAPITAL letters and shade this province yellow.
- **Part B** Locate and label the capital of Alberta and <u>underline</u>.

Part C Locate and label the following provinces and territory in CAPITAL letters and shade each as indicated:

British Columbia (pink) Saskatchewan (green) Northwest Territories (purple)

Part D Locate and label the following U.S. states in CAPITAL letters and shade each as indicated:

Idaho (red) Washington (orange) Montana (brown)

Part E Locate and label the following Alberta cities:

Red Deer Calgary Lethbridge St. Albert Airdrie Fort McMurray

Part F Locate and label the following cities in B.C. and Saskatchewan:

Kelowna Kamloops North Battleford Swift Current

Part G Locate and label the following and shade all lakes light blue:

Lesser Slave Lake Lake Athabasca

Part H Locate and label the following rivers and shade them light blue:

Athabasca River Peace River

Slave River South Saskatchewan River

North Saskatchewan River Bow River

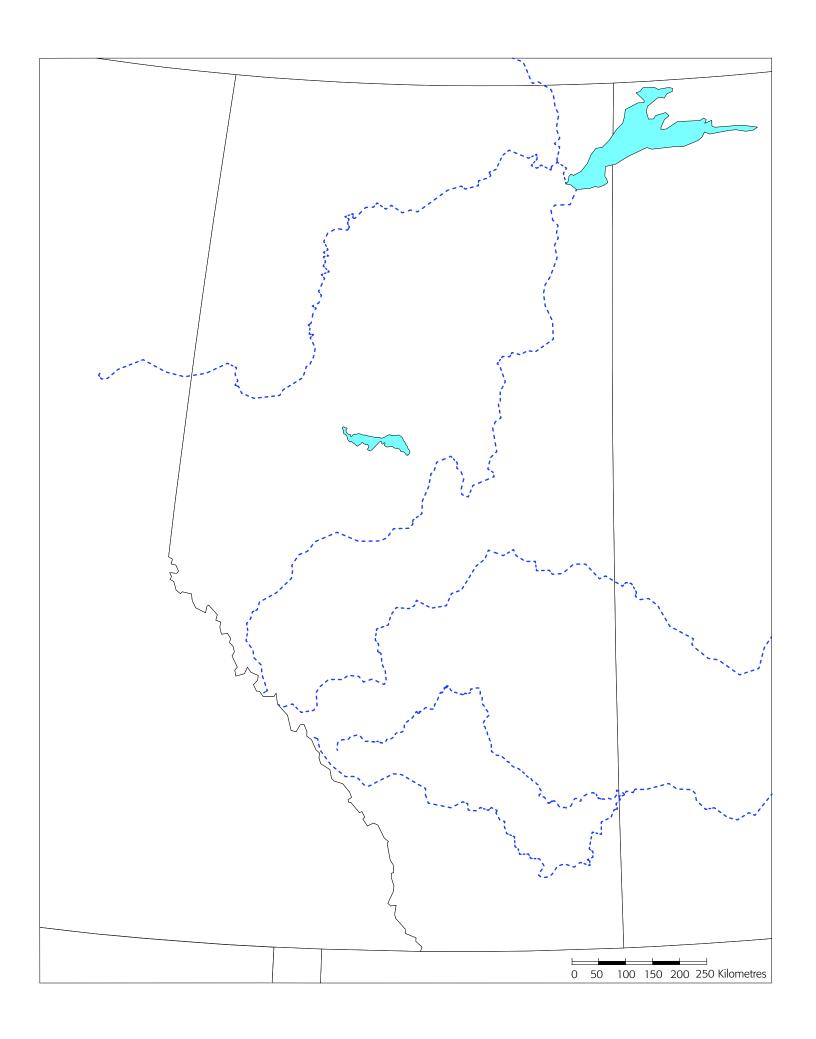
Red Deer River

Part I Locate and label the following lines of latitude:

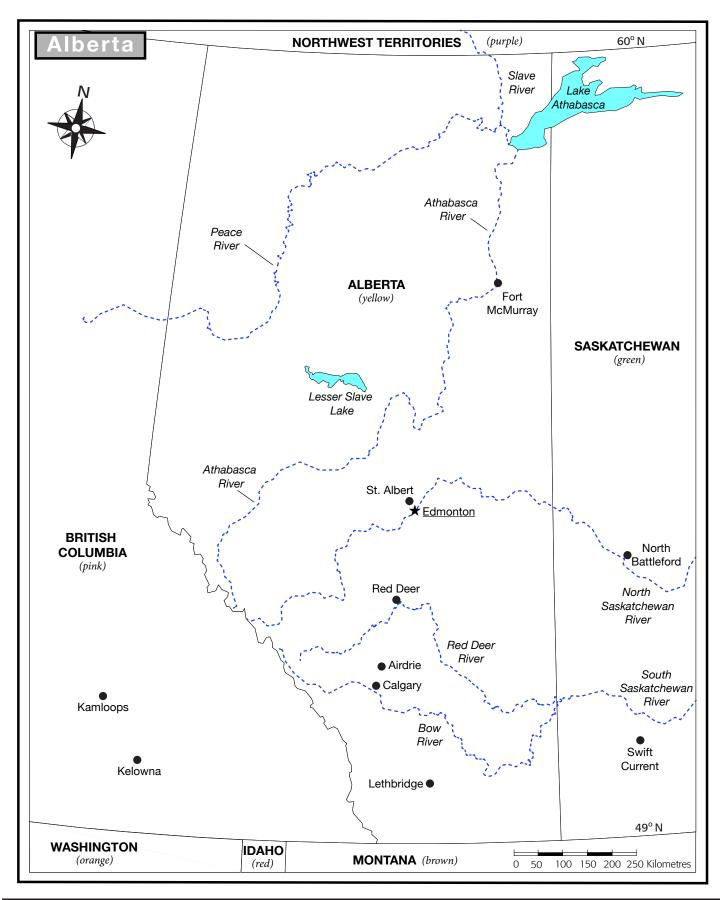
490 N 600 N

Part J Complete your map with a frame, title and compass. ★

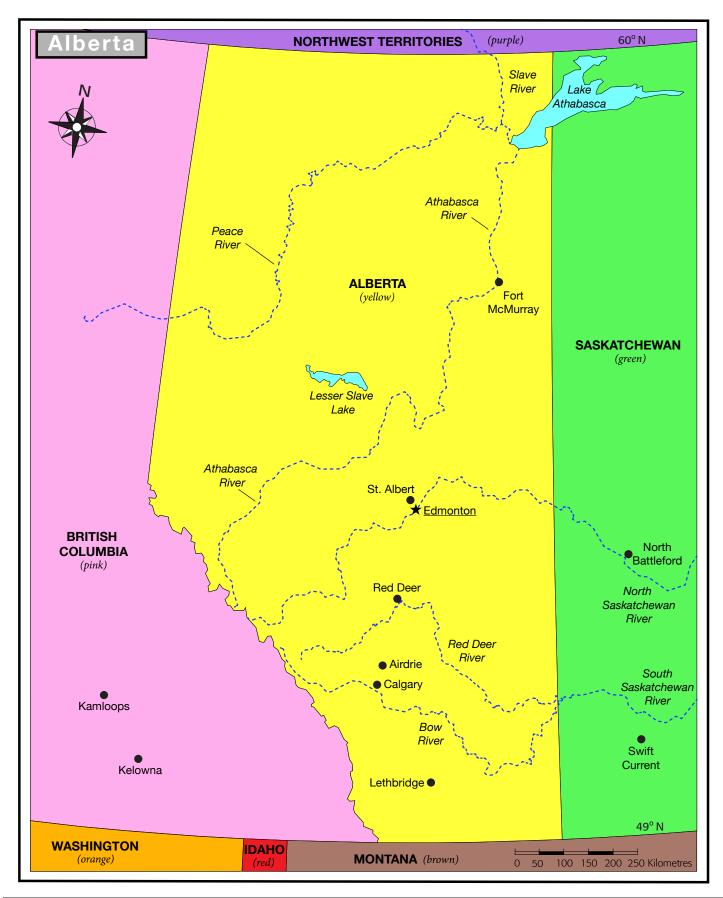














Complete this map assignment to better understand the article *King Charles Is Formally Crowned*.

INSTRUCTIONS

- 1. Obtain the required resources and read all the instructions before starting.
- 2. Colour your map <u>after</u> all labelling is completed.
- 3. Print in pencil only first, then go over the printing in black ink.
- 4. Work carefully and neatly.

Resources Required: pencil, black pen, pencil crayons, ruler, eraser and an atlas.

Part A Locate and label the following in CAPITAL letters and shade each as indicated:

Scotland (orange) England (red) Wales (pink) Northern Ireland (yellow) Ireland (green) France (brown)

Part B Locate and label the capitals of the United Kingdom and Ireland and <u>underline</u> each city name.

Part C Locate and label the following cities in England:

Sheffield Birmingham Liverpool Manchester Bristol Leeds

Part D Locate and label the following islands:

Outer Hebrides Islands Isle of Man

Inner Hebrides Islands Orkney Islands

Part E Locate and label the following and shade all salt water dark blue:

Atlantic Ocean North Sea

Irish Sea St. George's Channel Celtic Sea **Bristol Channel** Strait of Dover **English Channel**

Part F Locate and label the following rivers and shade them light blue:

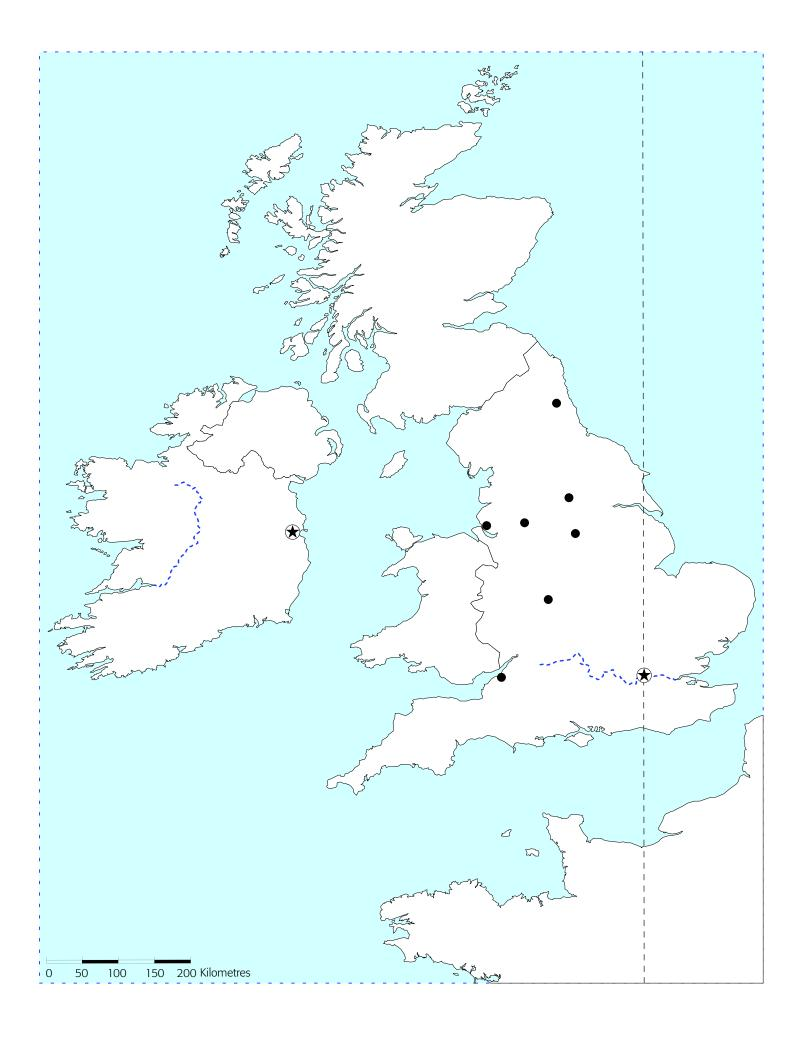
Thames River Shannon River

Part G Locate and label the Prime Meridian.

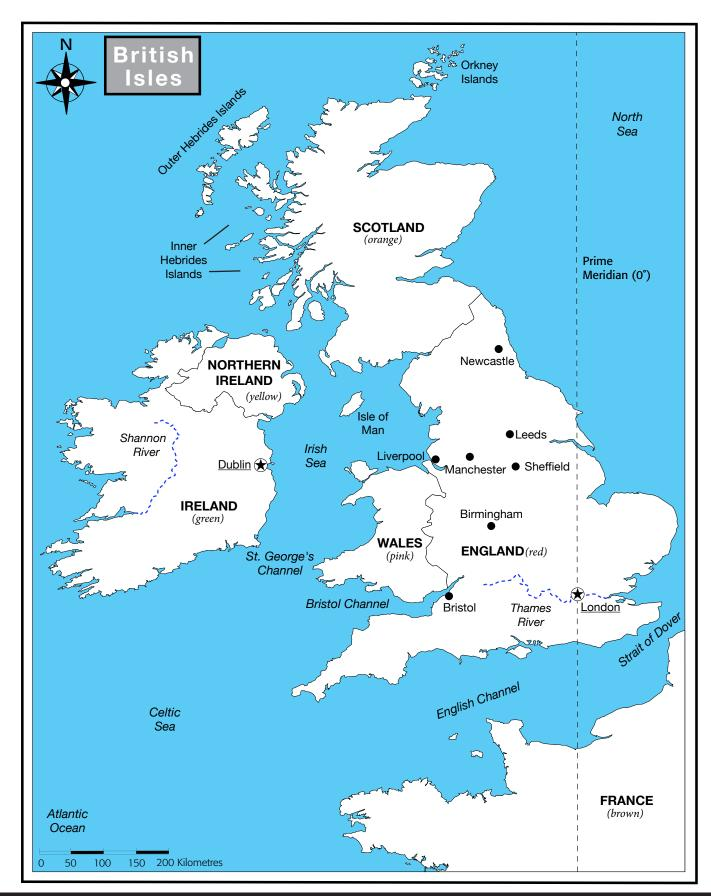
Part H Complete your map with a frame, title and compass. ★

















Complete this map assignment to better understand the article *Sudan On The Brink Of Disaster*.

INSTRUCTIONS

- 1. Obtain the required resources and read all the instructions before starting.
- 2. Colour your map after all labelling is completed.
- 3. Print in pencil only first, then go over the printing in black ink.
- 4. Work carefully and neatly.

Resources Required: pencil, black pen, pencil crayons, ruler, eraser and an atlas.

- **Part A** Locate and label Sudan in CAPITAL letters and shade this country green.
- **Part B** Locate and label the capital of Sudan and <u>underline</u>.

Part C Locate and label the following countries in CAPITAL letters and shade each as indicated:

Egypt (purple) Chad (red) Central African Republic (purple)

South Sudan (orange) Ethiopia (pink) Saudi Arabia (brown)

Part D Locate and label the capital of each country and <u>underline</u> each city name.

Part E Locate and label the following countries in CAPITAL letters and shade each as indicated:

Libya (orange) Cameroon (pink) Niger (yellow)

Uganda (yellow) Kenya (purple) Democratic Republic of the Congo (brown)

Somalia (orange) Eritrea (red) Djibouti (green) Yemen (yellow) Iraq (green) Iran (purple) Israel (yellow) Kuwait (yellow) Jordan (red)

Part F Locate and label the following and shade all salt water dark blue:

Indian Ocean Red Sea

Persian Gulf Mediterranean Sea

Part G Locate and label the following and shade all fresh water light blue:

Lake Chad Lake Turkana

Part H Locate and label the following rivers and shade them light blue:

Nile River White Nile

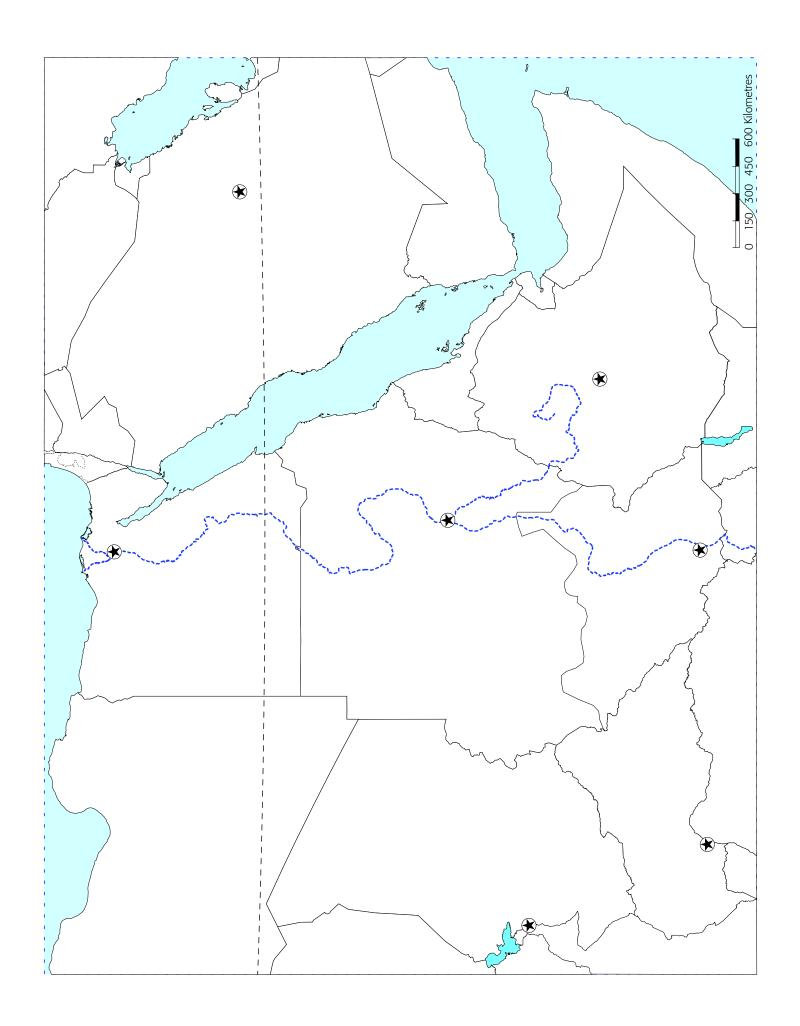
Blue Nile

Part I Locate and label the Tropic of Cancer (23° N).

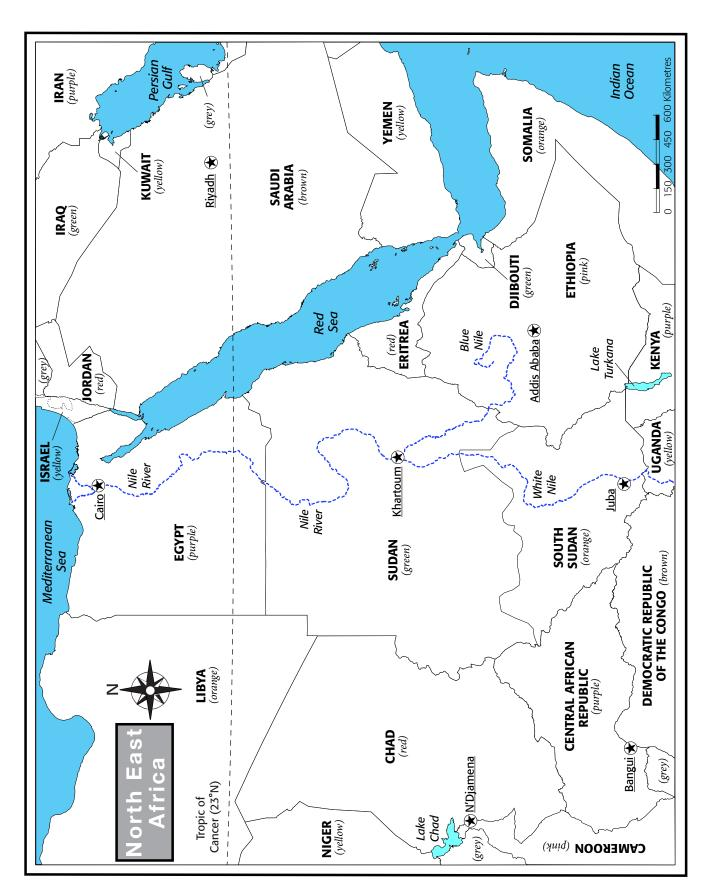
Part J Shade all remaining territory grey.

Part K Complete your map with a frame, title and compass bearing ★

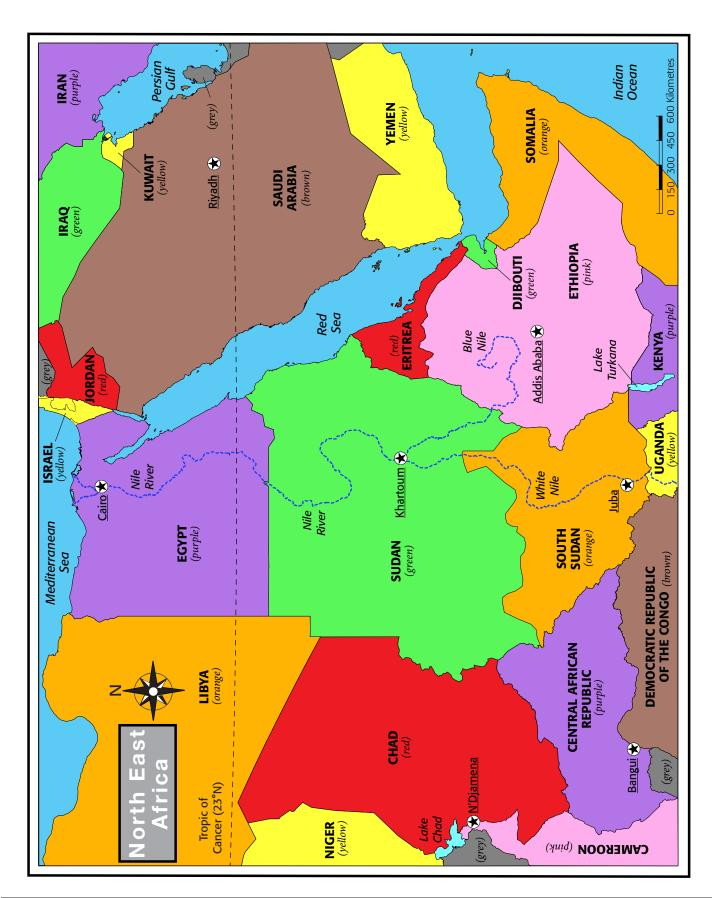












Order Form - Subscriptions





DELIVER TO (please print clearly)

TEACHER		SC	SCH00L ADDRESS					
EMAIL		AL						
()		CI	FV/	DDOV/MCE/TEDDITODY	DOCTAL CODE			
PHONE CLIPCOPINE CANONIC		LI	ΙΥ	PROVINCE/TERRITORY	POSTAL CODE			
PDF/WORD SUBSCRIPTIONS								
Publication	Language	Grade Level	A incurs (Carrier Da	Price	Amount			
The Osmadian Beaden	English	Grades 3 and up	4 issues (Sept De □ \$115	ec.) 8 issues (Sept. – May)				
The Canadian Reader What in the World? - Level 1	English English	Grades 5 and up	□ \$115 □ \$115	\$230				
What in the World? - Level 2	English	Grades 8 and up	□ \$115	\$230				
Nos Nouvelles	Français	À partir de la 3 ^e anné	· ·	□ 230 \$				
Le Monde en Marche - Niveau 1	Français	À partir de la 5 ^e anné		□ 230 \$				
Le Monde en Marche - Niveau 2	Français	À partir de la 8 ^e anné		□ 230 \$				
Le Monde en Marche - Micau 2	Trunquio	5 issues (Sept Ma						
Building Bridges - Level 1	English	Grades 5 and up	0 1000	\$150				
Building Bridges - Level 2	English	Grades 8 and up		□ \$150				
Bâtir des ponts - Niveau 1	Français	À partir de la 5 ^e anné	e	□ 150 \$				
Bâtir des ponts - Niveau 2	Français	À partir de la 8 ^e anné		□ 150 \$				
	,	1		Subtotal A	\$			
ONLINE INTERACTIVE SUBSC	DIDTIONS			0.0000000000000000000000000000000000000				
Publication	Language	Grade Level	20 issues (Cont. In	Price	Amount			
Currente AVido	English	Grades 3 and up	20 issues (Sept. – Ja	an.) 40 issues (Sept. – June)				
Currents4Kids	English English	Grades 7 and up	□ \$115	\$230				
News4Youth Infos-Jeunes	Français	À partir de la 3 ^e anné	· ·	□ 230 \$				
Infos-Ados	Français	À partir de la 7 ^e anné		□ 230 \$				
inios-Ados	Français A partif de la 7		C 🗆 113 \$	Subtotal B	\$			
Superior Sup	ON ac	dd 13% HST NB, NL,	NS & PEI add 15% H		Ψ			
(3)	011 01	1413/01101 1415,1412,	All others add 5% G					
Contenucati			THI Others and 370 G	TOTAL	\$			
BILLING OPTIONS		R	ILL TO (if different fro					
☐ Invoice school ☐ Invoice Bill To addres	SS	☐ Bill in the fall	TEE 10 (if different fro	mi school information)				
□ Purchase Order		_	NITACT					
Please charge to: ☐ MasterCard ☐ VISA			NTACT					
_		AC	DDRESS					
CARD NUMBER	EXPIR	DATE (MM/YY)						
			ГҮ	PROVINCE/TERRITORY	POSTAL CODE			
CARDHOLDER NAME	AME CVV CODE							
LESPLAN OFFICE USE: 2023-2024								
			(□ INVOICE #				
				□ C4K / I-J				
				□ N4Y / I-A				
			L	J 1171 / 1 / 1 / 1				

Order Form - Collections



Email to info@lesplan.com or fax to (888) 240-2246 or order online: www.lesplan.com

DELIVER TO (please print clearly)

		<i>/</i> \	\ .		٥	IUI		
		- 2 [Educ	atio	rvices Lt			
-				-				

Teachers Serving Teachers Since 1990

TEACHER	SC	SCH00L					
EMAIL		AI	DDRESS				
			T) /	DD.	WALCE (TERRITOR) /		
PHONE		LI	TY	PRU	OVINCE/TERRITORY	POSTAL CODE	
Publication	English	Français	Le	vel	Price Per Product	Amount	
Lesson Collections							
Critical Literacy					\$55 each		
News Literacy					\$55 each		
Note-Making					\$55 each		
Themed Collections							
Community Connections			☐ Level 1	☐ Level 2	\$55 each		
Text Collections							
The Canadian Reader	English	Français			Price Per Product	Amount	
Amazing Animals					\$18 each		
Animals and Us					\$27 each		
• Endangered Animals					\$21 each		
Government					\$18 each		
Health					\$42 each		
• Indigenous					\$27 each		
• O Canada - Volume 1					\$30 each		
• O Canada - Volume 2					\$27 each		
Ocean Animals					\$15 each		
Our Great Outdoors					\$15 each		
Reduce, Reuse, Recycle					\$18 each		
• Space					\$21 each		
• Technology					\$33 each		
The Environment and Us					\$24 each		
What in the World?	English	Français	Level 1	Level 2	Price Per Product	Amount	
• Animals					\$21 each	Amount	
Environment					\$36 each		
Government					\$27 each		
• Indigenous					\$18 each		
• Legislation					\$21 each		
• O Canada					\$21 each		
• Space					\$36 each		
• Technology - Volume 1					\$24 each		
					\$24 each		
Technology - Volume 2 Was Content					NS & PEI add 15% HST		
			All others add 5% GST				
					TOTAL		
Contenu co					IUIAL		
BILLING OPTIONS		В	ILL TO (if d	ifferent from s	chool information)		
☐ Invoice school ☐ Invoice	Bill To address						
☐ Purchase Order			ONTACT				
Please charge to: ☐ MasterCard ☐ VISA			ADDRESS				
	=	222					
CARDHOLDER NAME	EXPIRY DATE (MM	/ Y Y J				21.5	