

Maps

Alberta British Isles Sudan





A monthly current events resource for Canadian classrooms

Routing Slip: (please circulate)	



WHAT IN THE WORLD?

Level 2, 2022/2023: Issue 8

PUBLISHER

Eric Wieczorek

EDITOR-IN-CHIEF

Janet Radschun Wieczorek

ILLUSTRATOR

Mike Deas

CONTRIBUTORS

Krista Clarke

Rosa Harris

Catriona Misfeldt

Erin Thomas

WHAT IN THE WORLD? © is published eight times during the school year by:

LesPlan Educational Services Ltd.



#1 - 4144 Wilkinson Road Victoria BC V8Z 5A7 www.lesplan.com

PHONE: (toll free) 888 240-2212

FAX: (toll free) 888 240-2246

TWITTER: @LesPlan

SUBSCRIBE to WHAT IN THE WORLD? ©

at a cost of \$28.75 per month per school.

COPYRIGHT AND LICENCE

These materials are protected by copyright. Subscribers may copy each issue for use by all students and teachers within one school. Subscribers must also ensure that the materials are not made available to anyone outside their school.

COMPLIMENTARY SAMPLE

Please let us know if you or a colleague would like to receive a complimentary sample of any of our publications.

Hay'sxw'qa!

LesPlan is grateful to the Lkwungen Peoples, the Songhees and Esquimalt Nations, on whose unceded land we now live, and do our work.

We welcome your comments and appreciate your suggestions. Please contact us at any time.

MISSION STATEMENT

LesPlan Educational Services Ltd. aims to help teachers develop students' engagement in, understanding of, and ability to critically assess current issues and events by providing quality, up-to-date, affordable, ready-to-use resources appropriate for use across the curriculum.





I have had many parents comment to me about how great they think What in the World? is, and they look forward to each month's issue coming home... This is a great resource for a small country school to explore the global issues that affect us all.

> K. Camelon, Grade 7/8 teacher Admaston, ON

PUBLICATION SCHEDULE

A publication schedule listing the release dates for each issue is posted on the Subscriber page of our website at:

www.lesplan.com/en/subscribers



Complete this map assignment to better understand the article Albertans Are Going To The Polls.

INSTRUCTIONS

- 1. Obtain the required resources and read all the instructions before starting.
- 2. Colour your map <u>after</u> all labelling is completed.
- 3. Print in pencil only first, then go over the printing in black ink.
- 4. Work carefully and neatly.

Resources Required: pencil, black pen, pencil crayons, ruler, eraser and an atlas.

- Part A Locate and label Alberta in CAPITAL letters and shade this province yellow.
- Part B Locate and label the capital of Alberta and underline.

Part C Locate and label the following provinces, territory, and U.S. states in CAPITAL letters and shade each as indicated:

British Columbia (pink)

Northwest Territories (purple)

Idaho (red)

Saskatchewan (green)

Washington (orange)

Montana (brown)

Part D Locate and label the following Alberta cities:

Calgary Red Deer Lethbridge Airdrie

St. Albert Fort McMurray
Grande Prairie Medicine Hat

Part E Locate and label the following cities in B.C. and Saskatchewan:

Kelowna Kamloops
Cranbrook Dawson Creek
North Battleford Swift Current

Part F Locate and label the following and shade all lakes light blue:

Lesser Slave Lake Athabasca

Part G Draw and label the following rivers and shade them light blue:

Athabasca River Peace River

Slave River South Saskatchewan River

North Saskatchewan River Bow River Red Deer River Fraser River

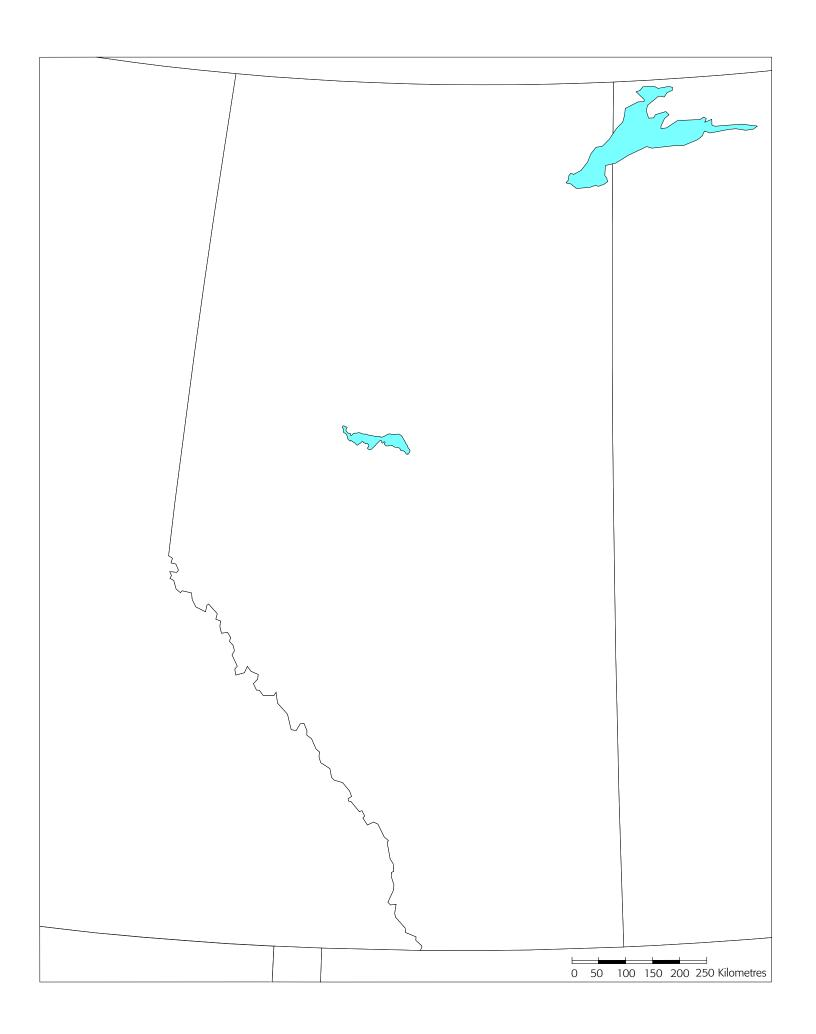
Columbia River

Part H Locate and label the following lines of latitude:

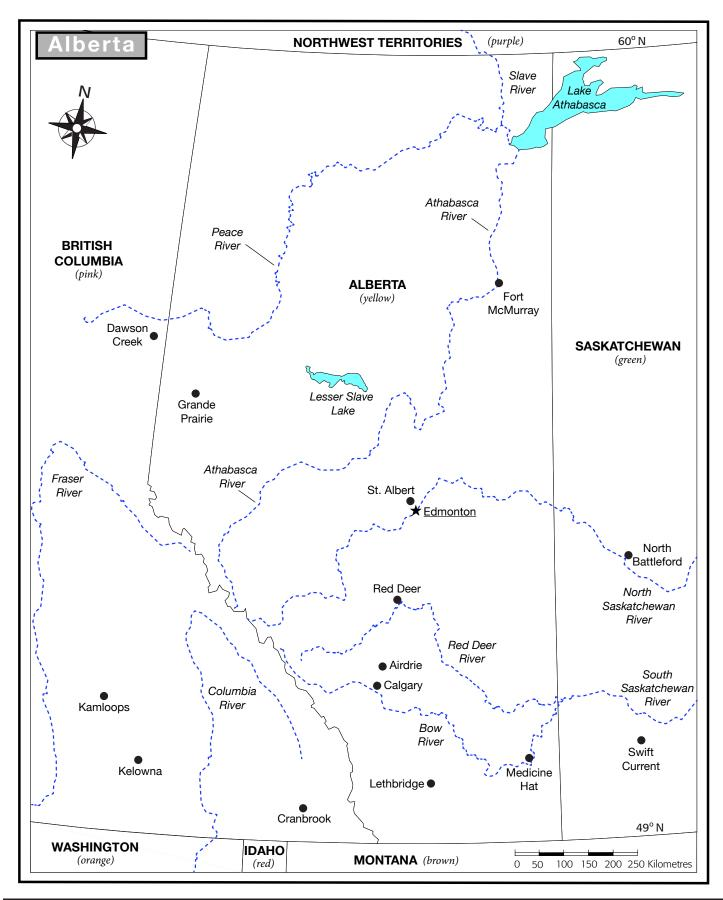
49° N 60° N

Part I Complete your map with a frame, title and compass. ★

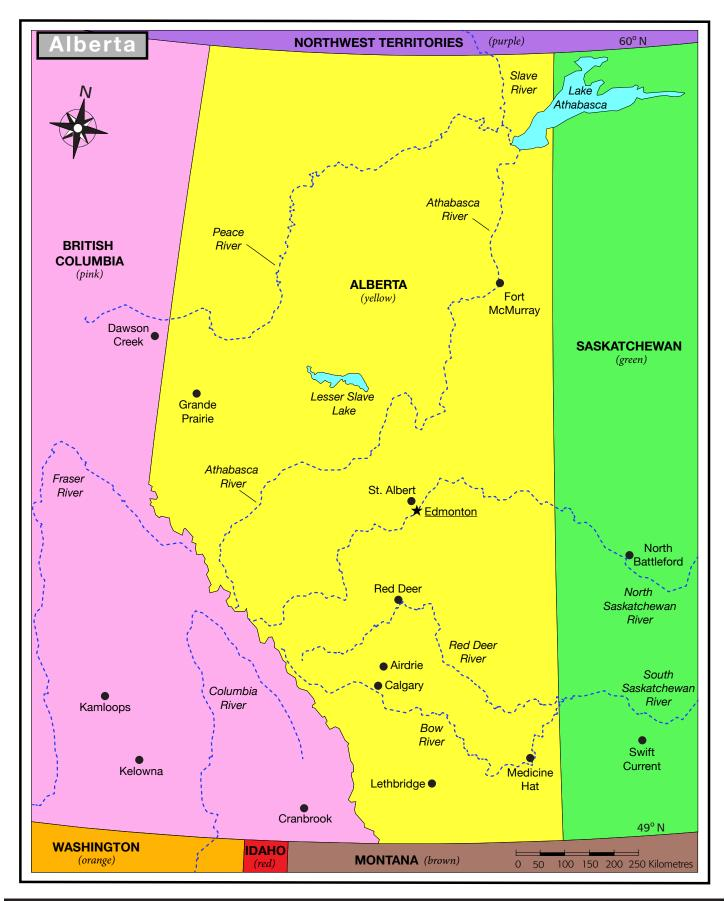














Complete this map assignment to better understand the article King Charles Is Formally Crowned.

INSTRUCTIONS

- 1. Obtain the required resources and read all the instructions before starting.
- 2. Colour your map <u>after</u> all labelling is completed.
- 3. Print in pencil only first, then go over the printing in black ink.
- 4. Work carefully and neatly.

Resources Required: pencil, black pen, pencil crayons, ruler, eraser and an atlas.

Part A Locate and label the following in CAPITAL letters and shade each as indicated:

Scotland (orange) England (red) Wales (pink)
Northern Ireland (yellow) Ireland (green) France (brown)

Part B Locate and label the capitals of the United Kingdom and Ireland and underline each city name.

Part C Locate and label the following cities in England:

Birmingham Liverpool Sheffield Leeds Bristol Manchester

Part D Locate and label the following cities in Scotland and Wales:

Glasgow Edinburgh

Cardiff

Part E Locate and label the following islands:

Isle of Man Outer Hebrides Islands

Inner Hebrides Islands Orkney Islands

Part F Locate and label the following and shade all salt water dark blue:

Atlantic Ocean
Moray Firth
North Channel
St. George's Channel
Bristol Channel

North Sea
Firth of Forth
Irish Sea
Celtic Sea
English Channel

Strait of Dover

Part G Draw and label the following rivers and shade them light blue:

Thames River Shannon River

Part H Draw and label the Prime Meridian.

Part I Complete your map with a frame, title and compass. ★

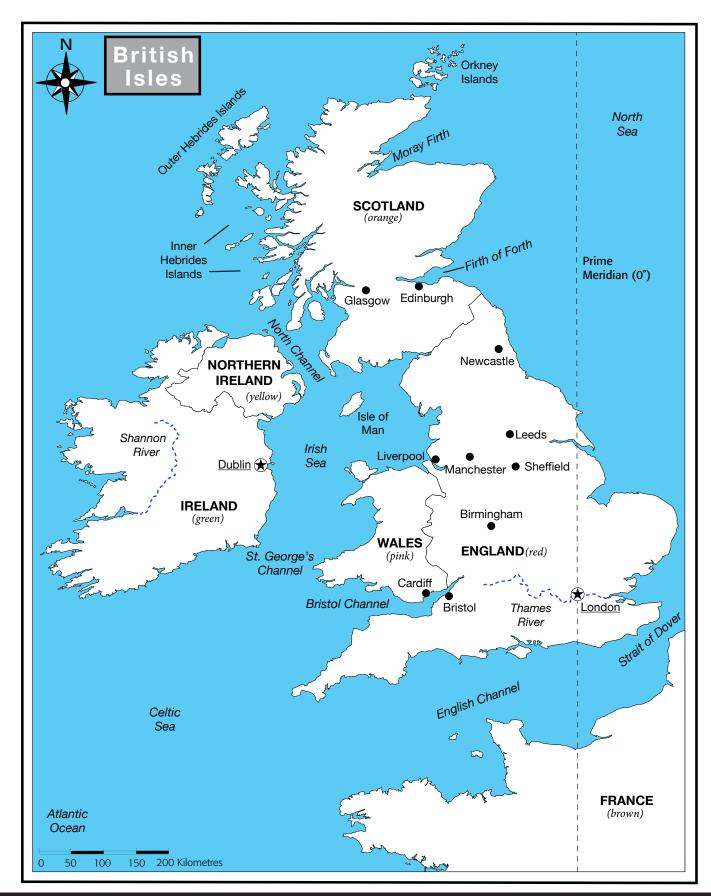




Ireland













Complete this map assignment to better understand the article Sudan On The Brink Of Disaster.

INSTRUCTIONS

- 1. Obtain the required resources and read all the instructions before starting.
- 2. Colour your map after all labelling is completed.
- 3. Print in pencil only first, then go over the printing in black ink.
- 4. Work carefully and neatly.

Resources Required: pencil, black pen, pencil crayons, ruler, eraser and an atlas.

- **Part A** Locate and label Sudan in CAPITAL letters and shade this country green.
- **Part B** Locate and label the capital city of Sudan and <u>underline</u>.

Part C Locate and label the following countries in CAPITAL letters and shade each as indicated:

Libya (orange) Chad (red)

South Sudan (orange) Central African Republic (purple)

Ethiopia (pink) Eritrea (red)

Egypt (purple) Saudi Arabia (brown)

Yemen (yellow)

Part D Locate and label the capital of each country and <u>underline</u> each city name.

Part E Locate and label the following countries in CAPITAL letters and shade each as indicated:

Niger (yellow) Cameroon (pink)

Uganda (yellow) Democratic Republic of the Congo (brown)

Kenya (purple) Somalia (orange)
Djibouti (green) Iraq (green)
Iran (purple) Kuwait (yellow)
Jordan (red) Israel (yellow)

Part F Locate and label the following and shade all salt water dark blue:

Indian Ocean Gulf of Aden Red Sea Persian Gulf

Mediterranean Sea

Part G Locate and label the following and shade all fresh water light blue:

Lake Chad Lake Turkana

Part H Draw and label the following rivers and shade them light blue:

Nile River White Nile

Blue Nile

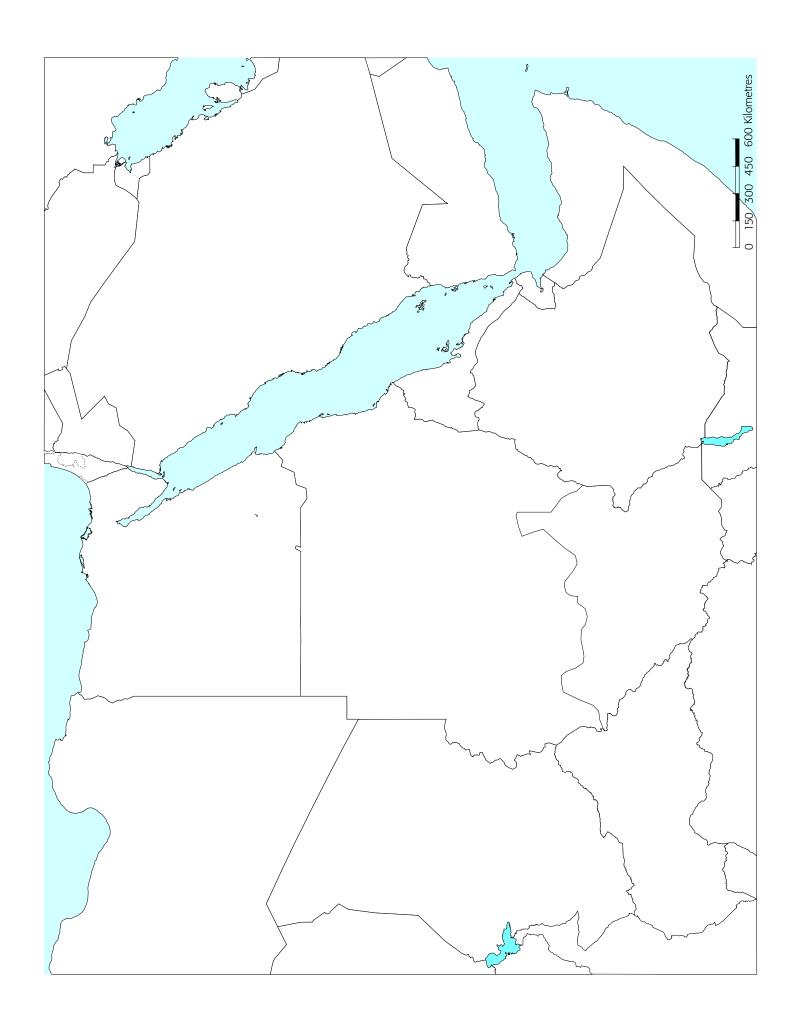
Part I Draw and label the Tropic of Cancer (23°N).

Part J Shade all remaining territory grey.

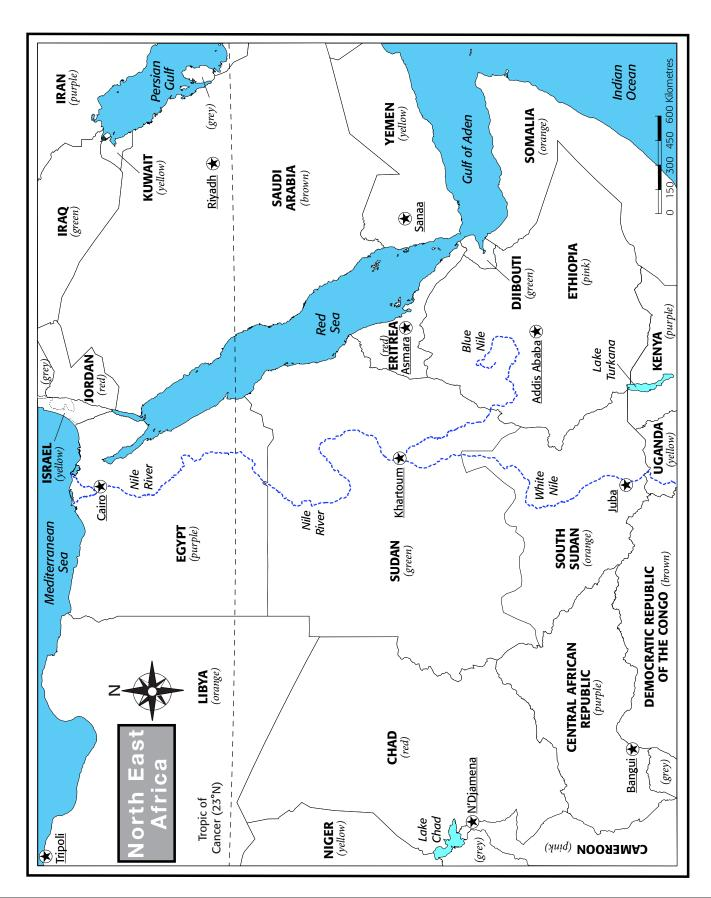
Part K Complete your map with a frame, title and compass bearing ★



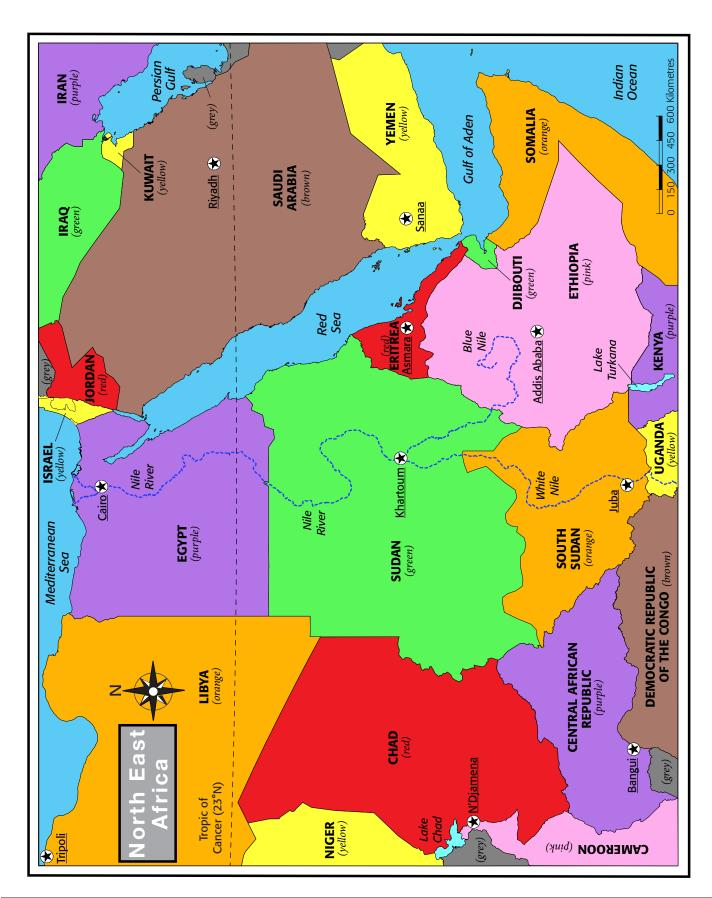
Sudan











Order Form - Subscriptions





DELIVER TO (please print clearly)

TEACHER			SCHOOL				
EMAIL			ADDRESS				
()							
PHONE		C	ITY	PROVINCE/TERRITORY	POSTAL CODE		
PDF/WORD SUBSCRIPTIONS							
Publication	Language	Grade Level		Price	Amount		
			4 issues (Sept I	Dec.) 8 issues (Sept. – May	<i>i</i>)		
The Canadian Reader	English	Grades 3 and up	□ \$115	□ \$230			
What in the World? - Level 1	English	Grades 5 and up	□ \$115	□ \$230			
What in the World? - Level 2	English	Grades 8 and up	□ \$115	□ \$230			
Nos Nouvelles	Français	À partir de la 3 ^e anno	ée □ 115 \$	□ 115 \$ □ 230 \$			
Le Monde en Marche - Niveau 1	Français	À partir de la 5 ^e anno		□ 230 \$			
Le Monde en Marche - Niveau 2	Français	À partir de la 8 ^e anno	ée □ 115 \$	□ 230 \$			
			5 iss				
Building Bridges - Level 1	English	Grades 5 and up		□ \$150			
Building Bridges - Level 2	English	Grades 8 and up		□ \$150			
Bâtir des ponts - Niveau 1	Français	À partir de la 5e anno		□ 150 \$			
Bâtir des ponts - Niveau 2	Français	À partir de la 8 ^e anno	ée	□ 150 \$			
				Subtotal A	\$		
ONLINE INTERACTIVE SUBSC	RIPTIONS						
Publication	Language	Grade Level		Price	Amount		
			20 issues (Sept				
Currents4Kids	English	Grades 3 and up	□ \$115	□ \$230			
News4Youth	English	Grades 7 and up	□ \$115	□ \$230			
Infos-Jeunes	Français	À partir de la 3 ^e anne	ée □ 115 \$				
Infos-Ados	Français	À partir de la 7 ^e anne	ée □ 115 \$	□ 230 \$			
vian Conte	,	-		Subtotal B	\$		
	ON ac	ld 13% HST NB, NL	, NS & PEI add 15% I				
o different			All others add 5% (
Contenu caras				TOTAL	\$		
BILLING OPTIONS		В	BILL TO (if different f	rom school information)			
☐ Invoice school ☐ Invoice Bill To addres	SS	☐ Bill in the fall					
☐ Purchase Order			ONTACT				
Please charge to: ☐ MasterCard ☐ VISA		3.	onne				
		Ā	DDRESS				
CARD NUMBER			ITY	PROVINCE/TERRITORY	POSTAL CODE		
CARRIAGE DED MANE				I NOVINCE/ I ENNITORY	1 OSTAL CODE		
CARDHOLDER NAME	EXPIRY	DATE (MM/YY)					
LESPLAN OFFICE USE: 2023-2024							
				☐ INVOICE #			
				□ C4K / I-J			
				□ N4Y / I-A			

Order Form - Collections



Email to info@lesplan.com or fax to (888) 240-2246 or order online: www.lesplan.com

DELIVER TO (please print clearly)

/ /	1/T	<i>/</i> \	\ .		٥	<i></i>	IUI
			- 2 [Educ	atio	nal Se	rvices Lt
-				-			

Teachers Serving Teachers Since 1990

TEACHER	SC	SCH00L				
EMAIL		AI	DDRESS			
()			T) /	DD.	WALCE (TERRITOR) /	DOOTAL CODE
PHONE		LI	TY	PRU	OVINCE/TERRITORY	POSTAL CODE
Publication	English	Français	Le	vel	Price Per Product	Amount
Lesson Collections						
Critical Literacy					\$55 each	
News Literacy					\$55 each	
Note-Making					\$55 each	
Themed Collections						
Community Connections			☐ Level 1	☐ Level 2	\$55 each	
Text Collections						
The Canadian Reader	English	Français			Price Per Product	Amount
Amazing Animals					\$18 each	
Animals and Us					\$27 each	
• Endangered Animals					\$21 each	
Government					\$18 each	
Health					\$42 each	
• Indigenous					\$27 each	
• O Canada - Volume 1					\$30 each	
• O Canada - Volume 2					\$27 each	
Ocean Animals					\$15 each	
Our Great Outdoors					\$15 each	
Reduce, Reuse, Recycle					\$18 each	
• Space					\$21 each	
• Technology					\$33 each	
The Environment and Us					\$24 each	
What in the World?	English	Français	Level 1	Level 2	Price Per Product	Amount
• Animals					\$21 each	Amount
Environment					\$36 each	
Government					\$27 each	
• Indigenous					\$18 each	
• Legislation					\$21 each	
• O Canada					\$21 each	
• Space					\$36 each	
• Technology - Volume 1					\$24 each	
					\$24 each	
Technology - Volume 2 Was Content					NS & PEI add 15% HST	
			O14 aud 13 /0 11	51 ND, NL,	All others add 5% GST	
					TOTAL	
Contenu co					IUIAL	
BILLING OPTIONS		В	ILL TO (if d	ifferent from s	chool information)	
☐ Invoice school ☐ Invoice	Bill To address					
☐ Purchase Order			ONTACT			
Please charge to: ☐ MasterCard ☐ VISA						
i lease charge to. 🖂 Mastereard 🖂 VISA		AI	DDRESS			
CARD NUMBER		CI	TY	PRO	OVINCE/TERRITORY	POSTAL CODE
	=	222				
CARDHOLDER NAME	EXPIRY DATE (MM	/ Y Y J				21.5