

Maps

France 1944

Italy





A monthly current events resource for Canadian classrooms

Routing Slip: (please circulate)



WHAT IN THE WORLD?

Level 1, 2024/2025: Issue 8

PUBLISHER

Eric Wieczorek

EDITOR-IN-CHIEF

Janet Radschun Wieczorek

ILLUSTRATOR

Mike Deas

CONTRIBUTORS

Rosa Harris Nicole MacLaren Catriona Misfeldt Claire Perrin

WHAT IN THE WORLD? © is published eight times during the school year by:

LesPlan Educational Services Ltd.



#1 - 4144 Wilkinson Road Victoria BC V8Z 5A7 www.lesplan.com

PHONE: (toll free) 888 240-2212

FAX: (toll free) 888 240-2246

TWITTER: @LesPlan

SUBSCRIBE to WHAT IN THE WORLD? ©

at a cost of \$28.75 per month per school.

COPYRIGHT AND LICENCE

These materials are protected by copyright. Subscribers may copy each issue for use by all students and teachers within one school. Subscribers must also ensure that the materials are not made available to anyone outside their school.

COMPLIMENTARY SAMPLE

Please let us know if you or a colleague would like to receive a complimentary sample of any of our publications.

Hay'sxw'qa!

LesPlan is grateful to the Lkwungen Peoples, the Songhees and Esquimalt Nations, on whose unceded land we now live, and do our work.

We welcome your comments and appreciate your suggestions. Please contact us at any time.

MISSION STATEMENT

LesPlan Educational Services Ltd. aims to help teachers develop students' engagement in, understanding of, and ability to critically assess current issues and events by providing quality, up-to-date, affordable, ready-to-use resources appropriate for use across the curriculum.





I have had many parents comment to me about how great they think What in the World? is, and they look forward to each month's issue coming home... This is a great resource for a small country school to explore the global issues that affect us all.

> K. Camelon, Grade 7/8 teacher Admaston, ON

PUBLICATION SCHEDULE

A publication schedule listing the release dates for each issue is posted on the Subscriber page of our website at:

www.lesplan.com/en/subscribers



Complete this map assignment to better understand the article *Celebrating Canada's Courage In WWII*.

INSTRUCTIONS

- 1. Obtain the required resources and read <u>all</u> the instructions before starting.
- 2. Colour your map **after** all labelling is completed.
- 3. Print in pencil only first, then go over the printing in black ink.
- 4. Work carefully and neatly.

Resources Required: pencil, black pen, pencil crayons, ruler, eraser and an atlas.

Part A Locate and label the following countries in CAPITAL letters and shade each as indicated:

United Kingdom (red) France (yellow)
Netherlands (orange) Belgium (purple)

Part B Locate and label the capital of each country and <u>underline</u> each city name.

Part C Locate and label the following countries in CAPITAL letters and shade each as indicated:

Germany (brown) Luxembourg (pink) Switzerland (red)
Italy (green) Spain (pink) Andorra (red)

Part D Locate and label the Normandy region in France.

Part E Locate and label the following cities:

Marseille Lyon Toulouse Antwerp Calais Groningen

Part F Locate and label the following and shade all ocean water dark blue:

Atlantic Ocean Bay of Biscay English Channel
Strait of Dover North Sea Mediterranean Sea

Part G Locate and label the following rivers and shade them light blue:

Seine River Rhone River Loire River


Part H Locate and label the Allied military forces in France from mid 1944 to early 1945:

United States (blue) United Kingdom (red) Canadian (green)

Part I Locate and label the Prime Meridian.

Part J Complete your map with a frame, title, and compass. ★



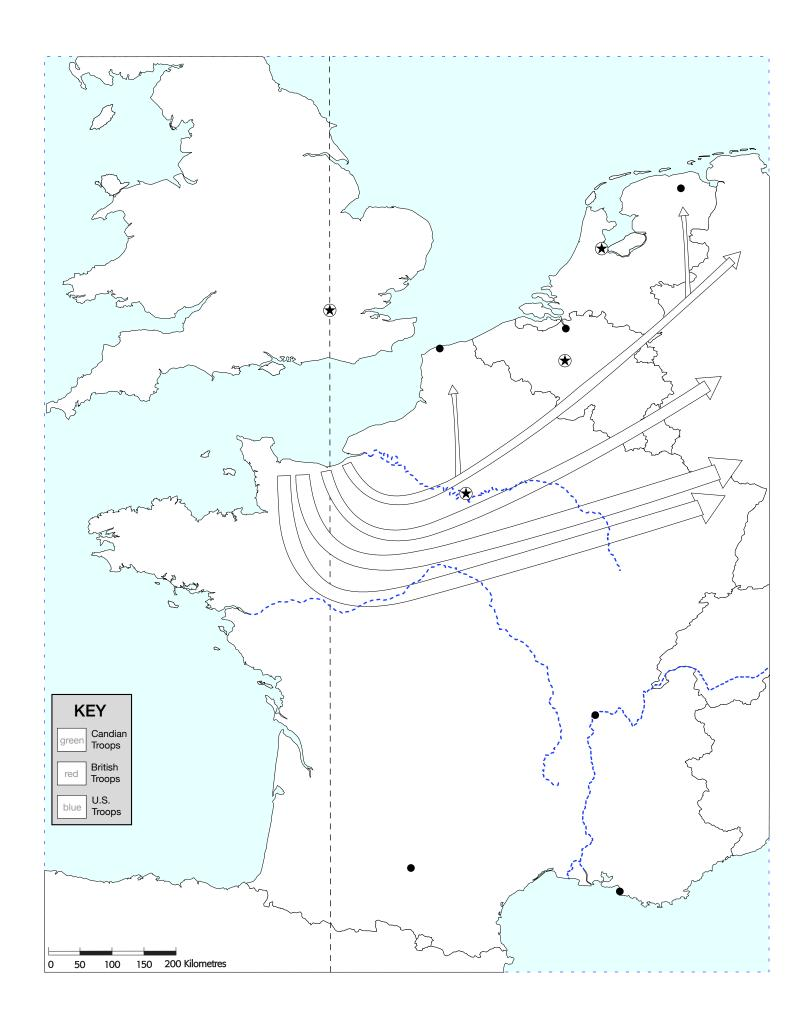




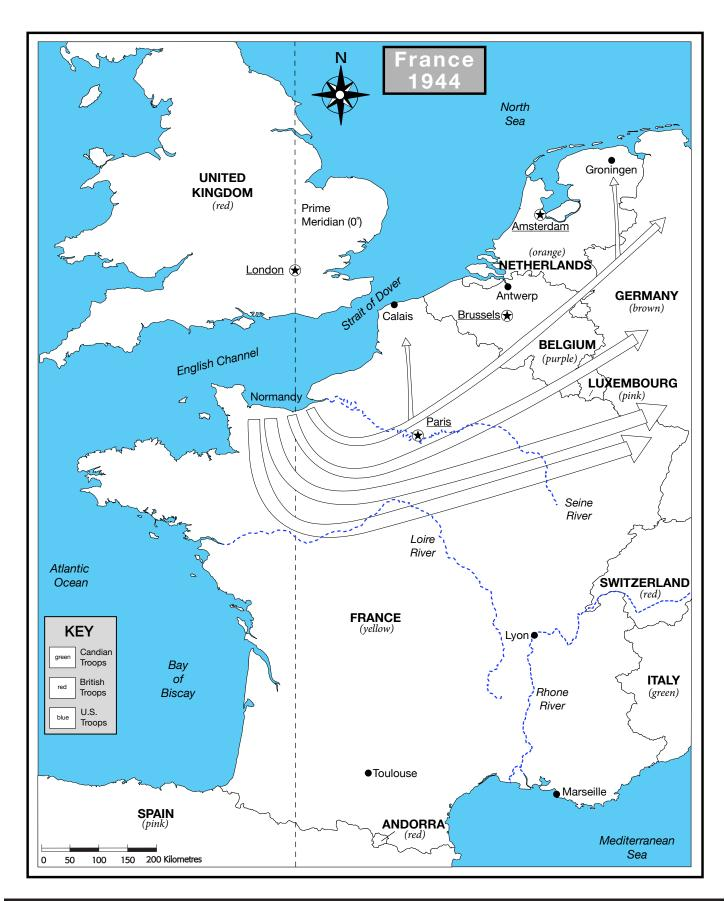


nce Netherlands

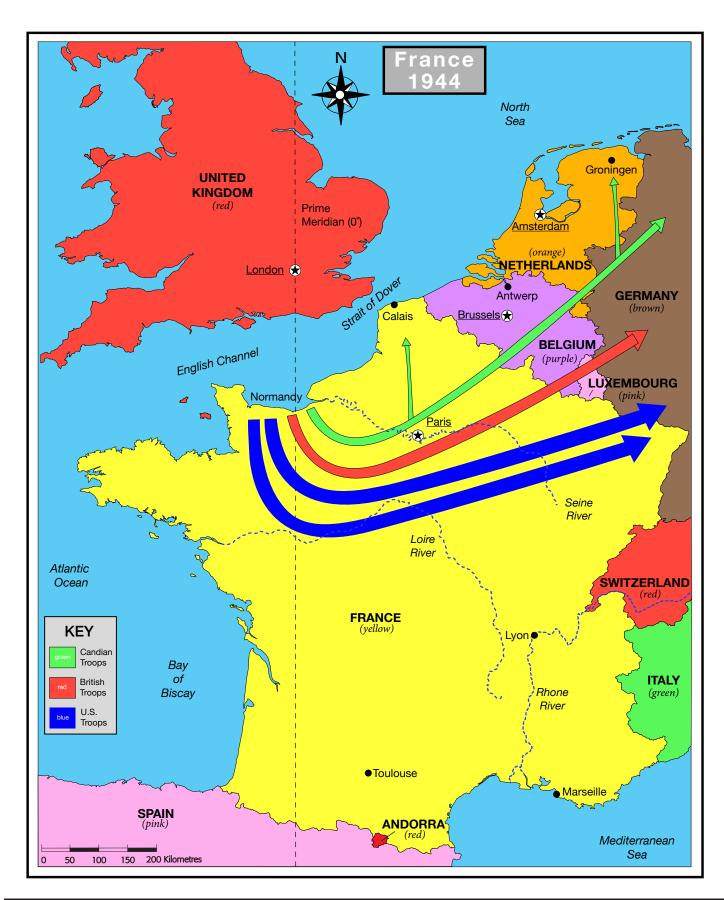
Germany













Complete this map assignment to better understand the article *The Passing of a Beloved Pontiff*.

INSTRUCTIONS

- 1. Obtain the required resources and read all the instructions before starting.
- 2. Colour your map <u>after</u> all labelling is completed.
- 3. Print in pencil only first, then go over the printing in black ink.
- 4. Work carefully and neatly.

Resources Required: pencil, black pen, pencil crayons, ruler, eraser and an atlas.

Part A Locate and label the following countries in CAPITAL letters and shade each as indicated:

Switzerland (red) Croatia (purple) Hungary (pink)
Bosnia and Herzegovina (red) Italy (green) Tunisia (orange)

Part B Locate and label the capital of each country and <u>underline</u> each city name.

Part C Locate and label the following countries in CAPITAL letters and shade each as indicated:

France (purple) Germany (brown) Austria (yellow)
Slovenia (orange) Malta (yellow) Algeria (pink)

Part D Locate and label the following cities:

Milan Naples Turin Palermo Genoa Bologna

Part E Locate and label the following and shade all salt water dark blue:

Mediterranean Sea Tyrrhenian Sea Ligurian Sea Strait of Sicily Ionian Sea Adriatic Sea

Part F Locate and label the following rivers and shade them light blue:

Po River Adige River Tiber River

Part G Locate and label the following islands:

Sicily Sardinia Corsica

Part H Shade all remaining territory grey.

Part I Complete your map with a frame, title and compass bearing. ★















Current Events, Clearly Explained



Students want to know what's happening in their world – but the news can be difficult and time-consuming to teach.

WE HAVE THE SOLUTION. (Five, actually.)

The Canadian Reader

PDF/Word resource

- ✓ Clearly written, leveled Canadian current events articles
- ✓ Literacy-based lesson plans
- ✓ Engaging, original illustrations
- ✓ Comics
- ✓ Map assignments

Product details: 8 issues. 38 pages. Available in English and in French for grades 3 and up (1 reading level).

grade 3 & up

What in the World?

- ✓ PDF/Word resource✓ National and international
- news stories
- ✓ Key vocabulary
- ✓ Background information
- ✓ Varied assignments
 that build content-area
 knowledge and enhance critical thinking
- ✓ Maps and illustrations

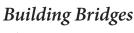
Product details: 8 issues. 60 pages. Available in English and in French, and in 2 reading levels, for grades 5 and up.

Currents4Kids.com News4Youth.com

- ✓ **Online** and interactive
- ✓ Weekly
- ✓ Auto-graded quizzes
- ✓ Comment page for students to respond to the stories
- ✓ Links to relevant articles, resources, maps, photos and videos
- ✓ Extension activities

Product details: 40 issues. **One subscription** allows all teachers and students access from any Internet-connected device at any time. Available in English and in French. *Currents4Kids/Infos-Jeunes*: Grades 3 and up (1 reading level). *News4Youth/Infos-Ados*: Grades 5 and up (3 reading levels).






- ✓ **PDF/Word** resource
- ✓ Builds understanding of current events that impact Indigenous Peoples and all Canadians
- ✓ Two theme-based articles and lesson plans
- ✓ Background information
- ✓ Consistent with First Peoples Principles of Learning
- ✓ Encourages a respectful, reflective, empathetic, and inquiring frame of mind

Product details: 5 issues. Variable page length. Available in English and in French, and in 2 reading levels, for grades 5 and up.



LesPlan Educational Services Ltd.

call toll free: 888 240-2212



Order Form - Subscriptions

Email to info@lesplan.com or fax to (888) 240-2246 or order online: www.lesplan.com



 $\begin{picture}(200,0) \put(0,0){\line(0,0){100}} \put(0,0){\line(0,0){10$

TEACHER EMAIL				SCHOOL ADDRESS				
PDF/WORD SUBSCRIPTIONS:	2025-2026							
Publication	Language Grade Lev			Price			Amount	
				4 issues (Sept De	c.) 8 issues (Sept. – May))		
The Canadian Reader	English	Grades 3 and up	9	□ \$115	□ \$230			
What in the World? - Level 1	English	Grades 5 and up	2	□ \$115	□ \$230			
What in the World? - Level 2	English	Grades 8 and up		□ \$115	□ \$230			
Nos Nouvelles	Français	À partir de la 3 ^e année		□ 115 \$	□ 230 \$			
Le Monde en Marche - Niveau 1	Français	À partir de la 5 ^e an	née	□ 115 \$	□ 230 \$			
Le Monde en Marche - Niveau 2	Français	À partir de la 8 ^e an	née	□ 115 \$	□ 230 \$			
					Subtotal A	\$		
ONLINE INTERACTIVE SUBSC	RIPTIONS	5: 2025-2026						
Publication	Language	ge Grade Level		Price			Amount	
				20 issues (Sept. – Jar	n.) 40 issues (Sept. – June))		
Currents4Kids	English	Grades 3 and up)	□ \$115	□ \$230			
News4Youth - Levels 1, 2, & 3	English	Grades 5 and up)	□ \$220	□ \$440			
Infos-Jeunes	Français	À partir de la 3 ^e an	née	□ 115 \$	□ 230 \$			
Infos-Ados - Niveaux 1, 2, et 3	Français	À partir de la 5 ^e an	née	□ 220 \$	□ 440 \$			
					Subtotal B	\$		
NB, NL, PEI add 15% HST NS add 14			% HS	HST ON add 13% HST HST				
Canada			A	ll others add 5% GS	Γ GST			
Contenui Cali					TOTAL	\$		
BILLING OPTIONS ☐ Invoice school ☐ Invoice Bill To address ☐ Bill in the fall			BILL TO (if different from school information)					
□ Purchase Order	·		CONTACT					
Please charge to: ☐ MasterCard ☐ VISA				ADDRESS				
CARD NUMBER								
אוויטרוטרוטרוטרוטרוטרוטרוטרוטרוטרוטרוטרוטרוט		EXPIRY DATE (MM/YY)		CITY				
CARDHOLDER NAME		CVV CODE		PROVINCE/TERRITORY F		OSTAL CODE		
LESPLAN OFFICE USE								
] INVOICE #			
] C4K / I-J			

□ N4Y / I-A